


Sandia RD - North of I-40

Short Route Designations	
16C	Open to Highway Legal Vehicles Only
19	Open to Highway Legal Vehicles Only
333A	Open to Highway Legal Vehicles Only
333E	Open to Highway Legal Vehicles Only
405	Open to Highway Legal Vehicles Only
438	Open to Highway Legal Vehicles Only
438A	Open to Highway Legal Vehicles Only
341	Open to Highway Legal Vehicles Only
341A	Open to Highway Legal Vehicles Only
488	Open to Highway Legal Vehicles Only

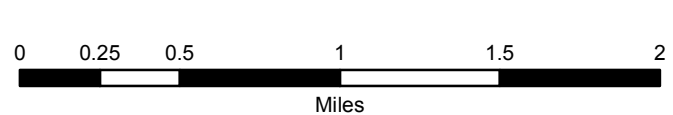

treadlightly!
LEAVING A GOOD IMPRESSION



Travel and recreate with minimum impact.
Respect the environment and the rights of others.
Educate yourself plan and prepare before you go.
Allow for future use of the outdoors by leaving it better than you found it.
Discover the rewards of responsible recreation.
For more information on Tread Lightly!, go to www.treadlightly.org or call 1-800-966-9900.

Legend

- Roads Open to Highway Legal Vehicles
- Roads Open to All Vehicles
- Trails Open to All Vehicles
- Trails Open to Vehicles 50" or Less in Width
- Trails Open to Motorcycles Only
- Interstate
- Highways, U.S., State, County
- Other Public Roads
- Short Route Identifier
- Motorized Trailhead
- FS Campground
- Information Site
- Picnic Area
- Peaks
- Forest or Unit Boundary
- National Forest System Lands
- Non-National Forest System Lands within the National Forest
- Wilderness Areas
- Political Boundary

See the other side of this map for the Sandia RD - Cedro Area

